



FLL Master Plan Update Technical Advisory Committee (TAC) Briefing #1

September 28, 2016

TAC Committee

Preliminary Draft - For Discussion and Review Purposes Only



Role:

To provide input on the master planning analysis from the technical and operational perspectives.





Briefing Agenda



Background

Master Planning Team

Study Overview

Master Planning Process and Schedule

FLL – The Airport in Context

Internal Visioning Charrette – Key Themes

Aviation Activity Forecasts

Landside Analyses and Integration with Regional Transportation Modes and Initiatives

Next Steps







Background





October 2014 – County Commission Board approved RFP No. R1277707P1 for Airport Master Plan Update Consultant Services

January 2015 – Final Evaluations and Rankings Completed

March 2015 – County Commission Board Approved Ranking and Negotiations Commenced

October 2015 – County Commission Board Approves Agreement with Ricondo & Associates, Inc. for Airport Master Plan Update Consultant Services

November 2015 – Notice to Proceed Issued







Master Planning Team







Study Overview





Changes in the overall aviation market and the global economy warrant master plan updates.

Federal Aviation Administration (FAA) and the Florida Department of Transportation (FDOT) will partly fund the master plans.

Two sequential phases were identified to correlate with federal and state funding.







6

FLL Master Planning Process and Schedule







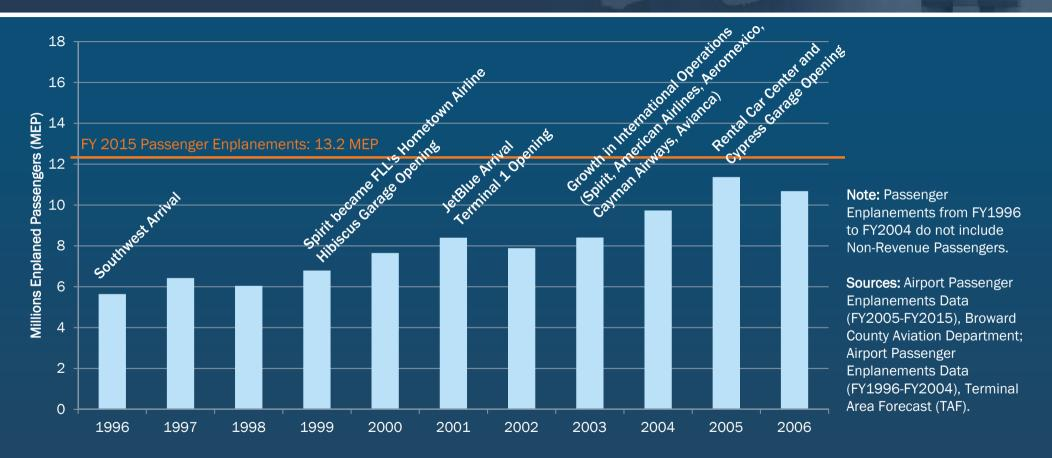
The Airport in Context

A. FLL Historical PerspectiveB. FLL's Role Today





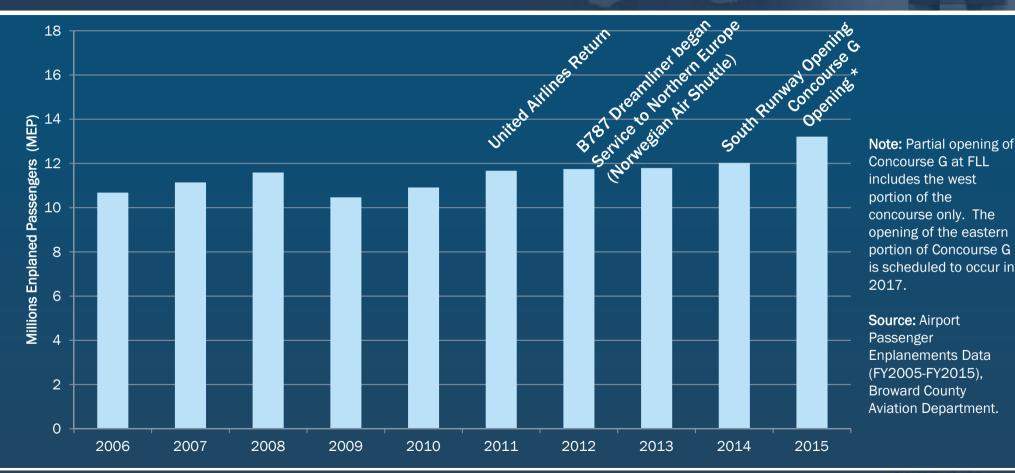
FLL Historical Perspective: 1996-2006







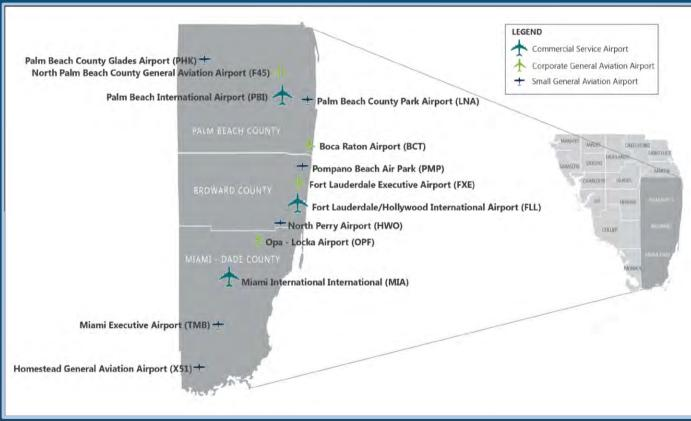
FLL Historical Perspective: 2006-Present







FLL Role Today



Sources: Woods & Poole Economics, Inc., March 2016; Map Resources, March 2016.





Physical Constraints of the Airport FLL Physical Airport Attributes

Preliminary Draft - For Discussion and Review Purposes Only

95 Aviation Support 595 Undeveloped RWY 101/28R Undeveloped Aircraft Rescue and Fire Passenger Terminal Complex Fighting Remote * Parking Undeveloped eneral Aviation S.W. 42th St Marina Undeveloped RWY 10R/281 --Green Belt Griffin Rd

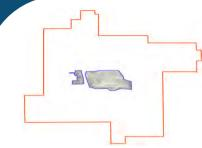
Sources: Broward County Aviation Department, FLL Airport Layout Plan, August 2013; Broward County Aviation Department, Interlocal Agreement Entered into by and between City of Dania Beach and Broward County, November 2013.






Physical Constraints of the Airport Comparable Airport Boundaries

Preliminary Draft - For Discussion and Review Purposes Only



Denver International Airport (Ratio 18.5:1)

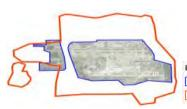




Orlando International Airport (Ratio 7.3:1)

LEGEND

FLL Property Boundary - 1,810 Acres MCO Property Boundary - 13,297 Acres



Baltimore/Washington International Airport

(Ratio 2.2:1)

FLL Property Boundary - 1,810 Acres BWI Property Boundary - 3,596 Acres



Dallas-Fort Worth International Airport (Ratio 9.5:1)

LEGEND

FLL Property Boundary - 1,810 Acres



Atlanta-Hartfield International Airport (Ratio 2.6:1)

LEGEND FLL Property Boundary - 1,810 Acres ATL Property Boundary - 4,700 Acres.



Miami International Airport (Ratio 1.8:1)

LEGEND FLL Property Boundary - 1,810 Acres MIA Property Boundary - 3,230 Acres



13



Existing Cargo Tenant Facilities



Source: Fort Lauderdale Hollywood International Airport 2015 Aerial, Provided By Broward County Aviation Department.





Existing General Aviation Tenant Facilities



Source: Fort Lauderdale Hollywood International Airport 2015 Aerial, Provided By Broward County Aviation Department.





Physical Constraints of the Airport FLL Development Opportunities and Constraints

95 Terminal 2 Terminal 1 Terminal 3 S.W. 42th St Terminal d Boater's Park Dania Cut-off Canal The little -Green Belt LEGEND ---- Existing Airport Property Boundary Grittin Road ---- Runway Protection Zone Griffin Rd //// Reserved for Future Development Property Disposal per Interlocal Agreement Available Land Uses Buildings/Structure Community Parks Dania Cut-off Canal Environmental Community Sensitive Areas Wetlands/Water Feature





FLL Current Long-term Airport Plan







Internal Visioning Charrette – March 2016

Key Themes

General Themes for the Airport

- Planning process needs to include partners (transit, port, CVB) to ensure synergy; Be creative and innovative with key stakeholder partners, particularly FLL's three airlines that have emphasized that they want to grow and grow quickly.
- Keep that easy-in/easy-out and hometown feel as best we can at FLL.
- Maintain "balance" among all facilities.





Market Opportunities for the Airport

- Maintain a diverse air carrier base; consideration for potential mergers among FLL's dominant airlines.
- International Airlines and traffic growth how much should BCAD be in the forefront of pursuing international activity? Do we want to compete with Miami? What does international growth mean in terms of facility development for FLL?
- Can we expand cargo? Is it truly in our future (why or why not)? Expansion of cargo needs to provide consideration for potential noise impacts.





- Roadway system and parking facilities are becoming deficient; Are there things that we can do to increase our accessibility?
- Ensure that users can get in and out safely and efficiently. Focus on both terminal and non-terminal roadways, curbfront/passenger roadway crossings and overall walking distances.
- Leverage multimodal opportunities to Port, convention center, and beyond.
- How will the demographics affect airport facility and regional transportation needs?
- How do we ensure seemless connectivity for all passengers (and their baggage) between transportation modes?





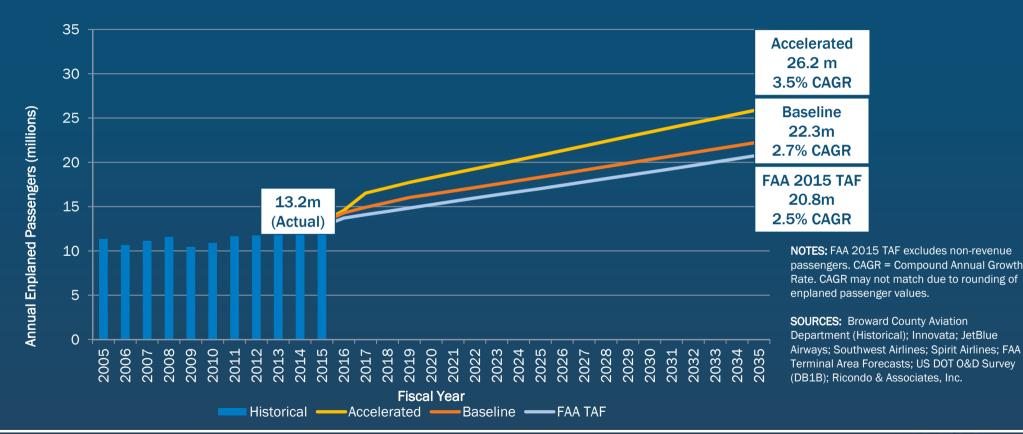
- Avoid or minimize building throw-away investments.
- Identify the highest and best value use of scarce airport property including assessing facility needs as tenant leases expire; explore opportunities to optimize real estate holdings.
- How do we make sure that people can safely and quickly get from one end of where you start out to the very end?





AVIATION ACTIVITY FORECASTS

Forecasts – Enplaned Passengers Preliminary Draft – For Discussion and Review Purposes Only Baseline, Accelerated Baseline, and FAA 2015 TAF

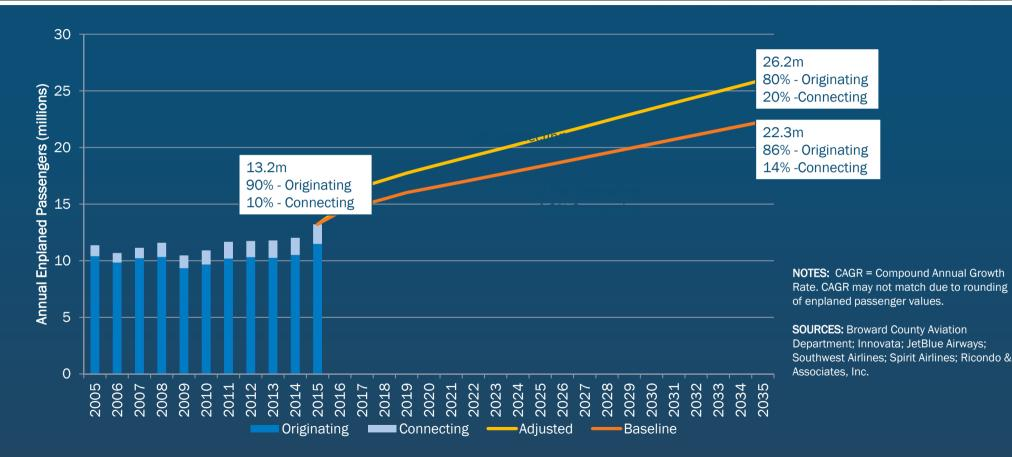






Master Plan Forecasts

Draft Forecasts – Enplaned Passengers (Originating vs. Connecting)

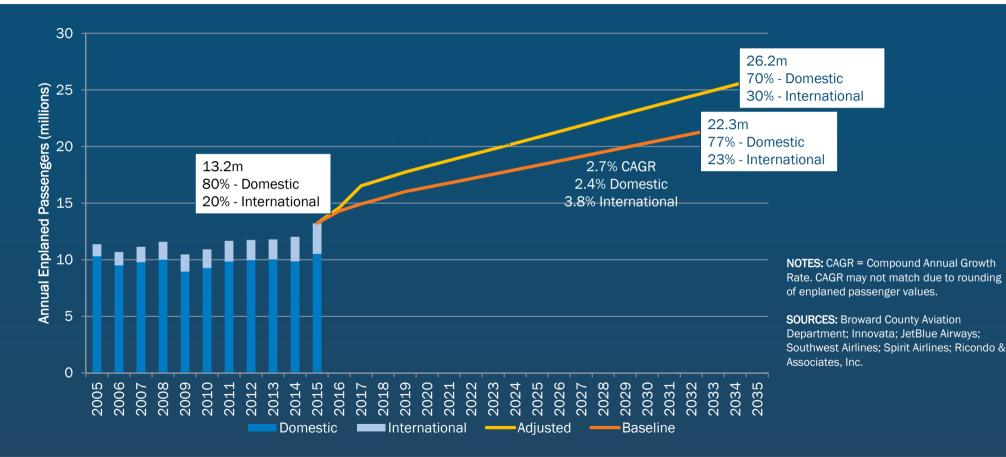






Master Plan Forecasts

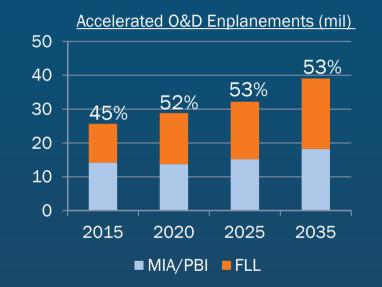
Draft Forecasts – Enplaned Passengers (Domestic vs. International)









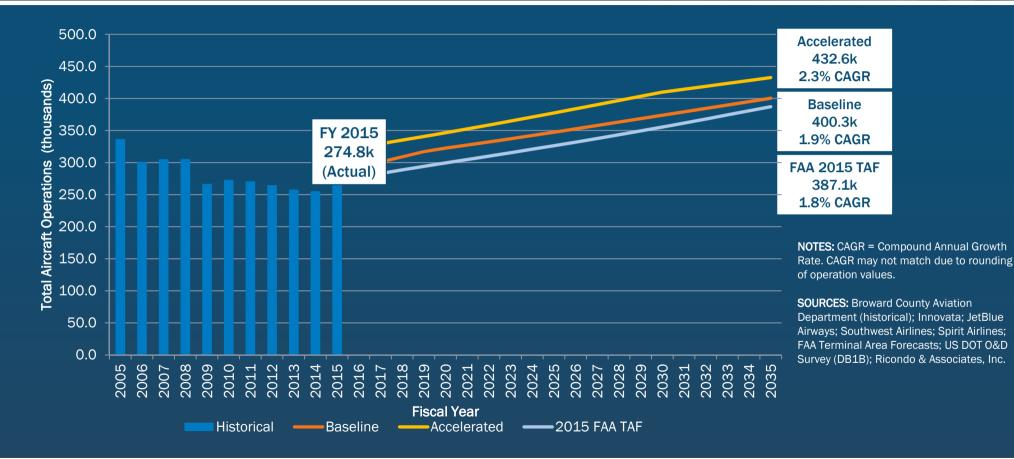


Sources: Broward County Aviation Department,; US DOT 0&D Survey (DB1B), Ricondo & Associates, Inc. (Historical 0&D estimates and forecasts).





Forecasts – Total Aircraft Operations Preliminary Draft – For Discussion and Review Purposes Only Baseline, Accelerated Baseline, and FAA 2015 TAF







• • • • • • •

FLL Immediate Needs

5-Year (2020) Capacity Assessment, Needs and Solutions/Options for:

- Gates
- Hardstands
- Terminal/Passenger Processing Facilities
- Public Parking
- Terminal Access


West Side Land Use Plan and Integrated Facility Layout Plan and Airside Access Plan

North Side Land Use Plan and Integrated Facility Layout and Airside Access Plan





FLL Landside Analyses Study Area







FLL Landside and Access Flows







Regional Roadway Studies to be Inventoried

FDOT District 4 Exit Ramp Assessment for FLL, August 2014

FDOT District 4 US1 and Griffin Road Intersection Study (2015)

Broward County Intermodal Center and People Mover System – FLL to Port Everglades (June 2009)

FDOT I-95 Interchange Master Plan Study

FDOT I-95 Express Lanes Phase 2 Project

Corridor Traffic Analysis Report for I-95 Express Phase 3C

I-95/I-595 Interchange Modification Report







Preliminary Draft – For Discussion and Review Purposes Only Integration with Regional Transportation Modes and Initiatives

- MPO's Transportation Improvement Program
- Commitment 2040 MPO's Long Range Transportation Plan
- SR-7 Multimodal Improvements Corridor Study
- The WAVE
- All Aboard Florida
- Tri-Rail Coastal Link Commuter Rail Service
- Airport/Seaport Connectivity
- State Transportation Improvement Program FDOT District 4's Five Year Adopted Work Program
- FLL Connectivity with Freeway Management System







Preliminary Draft – For Discussion and Review Purposes Only Broward County Transit / WAVE Streetcar Initiatives

Strategic Goal: Improve <u>intra-airport connectivity</u> and, to the extent practical or possible, also <u>improve connectivity</u> <u>to various County and regional multi-modal initiatives</u> planned directly east of the Airport.





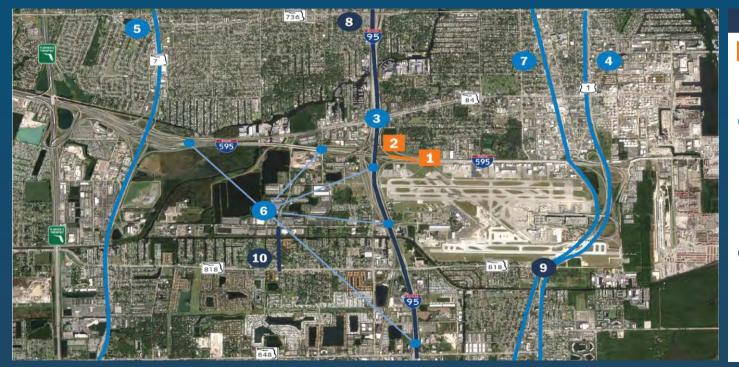
SOURCES: JACOBS, Central Broward Transit Study Phase 1/WAVE Extensions, April 2016.





Regional Transportation Initiatives

Strategic Goal: Improve <u>intra-airport connectivity</u> and, to the extent practical or possible, also <u>improve connectivity</u> <u>to various County and regional multi-modal initiatives</u> planned directly east of the Airport.



LEGEND

Broward MPOs Transportation Improvement Programs (TIP):

- 1. Bridge Rehabilitation
- 2. Interchange Improvement

Broward MPO Commitment 2040:

- 3. Interchange Modification
- 4. US 1 Corridor Bus Service Upgrades
- 5. SR 7 Multimodal Improvements
- 6. Assigned Locations for SIS (Strategic Intermodal System)
- 7. All Aboard Florida Station

FDOT District 4 Adopted 5 Year Work Program (STIP):

- 8. Addition of lanes, express lanes, arterial traffic management and corridor interchange master plan
- 9. PD&E on Griffin Rd and US-1 intersection
- 10. Addition of lanes reconstruction1317



Source: Kimley Horn And Associates, Inc., April 2016.



Demand/Capacity – Landside Systems and non-Terminal Area Facilities

Other Immediate Needs – Public Safety Facilities, North and West Side Land Use Plans





THANK YOU

THE S





